

Newcastle International Airport

Airspace Change Proposal Consultation Feedback report November 2017

Standard Terminal Arrival Route (STAR)

And

PRNAV – GNSS approaches

1.0 Introduction

This report provides feedback to stakeholders and respondents to the Newcastle International Airport (NIA) Airspace Change Proposal (ACP). The Proposal put forward for consultation the establishment of more accurately defined arrival routes. Whilst NIA already publish and operate final approach procedures and standard routes for inbound aircraft, the proposed defined routes embrace new technology and utilise satellite navigation. The consultation commenced on the 10th March 2017 and finished on the 2nd June 2017.

2.0 Stakeholder engagement

A number of methods were used to engage with stakeholders and publicise the proposals within the local communities. A list of the key stakeholders can be seen in Annex A.

- Direct communication:
- Social media and Website:
- Libraries
- Local press
- Drop in sessions
- Airport Consultative Committee
- Local Authority meetings

3.0 Summary of feedback

In total 92 responses were made to the consultation, with the majority of people responding via the survey monkey application.

Four formal objections were made from NATS, DTVA and two individuals. Following dialogue with one of the individuals they requested to withdraw their objection, however, for transparency purposes we have noted this objection. The second individual questioned the methodology for SIDS and STARS, rather than the NIA proposal.

NIA remain in close dialogue with NATS and DTVA to resolve their objection and work together to implement the STAR PRNAV proposal and have already modified the proposal noted below.

4.0 Summary of Respondents

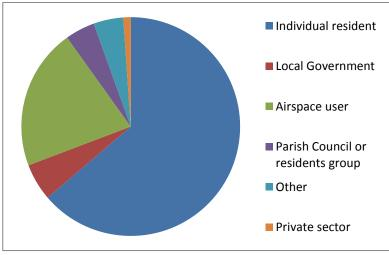


Figure 1: Breakdown of Respondents

The main based airlines Jet2, easyJet, Emirates, Thomson and Thomas Cook responded with no objection. 20 Airspace users responded, with DTVA and NATS raising concerns.

A total of 56 individual residents responded with a number of positive comments, including the following:

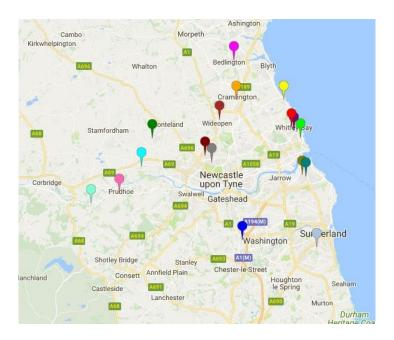


Figure 21: Google Map showing breakdown of Individual Respondents who provided Postcodes

We received 5 responses from Local Authorities, again all with support and no objection. 4 Parish Council / resident groups replied: this included a response from the Airport Consultative Committee which represents all of the local Parish Councils.

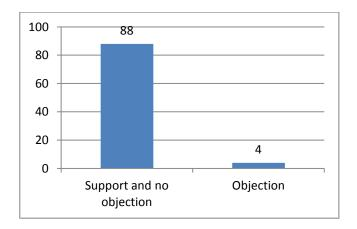


Figure 3: Breakdown of Responses

5. 0 Final proposal

As a result of the response received from Durham Tees Valley Airport, the initial level the STAR commences was amended from FL130 to FL140 to facilitate traffic.

6.0 Next Steps

The proposal was submitted to the CAA's Safety and Airspace Regulation Group on the 9th November 2017, for their consideration over a 16 week period.

If you have any concerns regarding the consultation process, please contact the CAA

Airspace Regulator (Co-ordination)
Airspace, ATM and Aerodromes
Safety and Airspace Regulation Group
CAA House
46 – 59 Kingsway
London
WC2B 6TE

Email: airspace.policy@caa.co.uk

Annex A

Indicative list of key Consultees

Airport Related

Airport Users and Airlines

Aer Lingus

Air France

Air Malta

Balkan Air

BMI Regional

Dritiah Airwaya

British Airways

Citywing Aviation Services

Eastern Airways

easyJet

Emirates

Flybe

Jet2.com

KLM

Northumbria Flying School

Northumbria Helicopters

Ryanair

SAS

Thomas Cook

Thomson

Vuelling

Airspace Users and National Air Traffic Management Advisory Committee (NATMAC)

Airport Operators Association (AOA)

Aircraft Owners and Pilots Association (AOPA)

Aviation Environment Federation

BAE Systems

British Airline Pilots Association (BALPA)

British Air Transport Association (BATA)

British Balloon and Airship Club (BBAC)

British Gliding Association (BGA)

British Hang Gliding and Paragliding Association (BHPA)

British Helicopter Association

British Microlight Aircraft Association (BMAA)

British Model Flying Association (BMFA)

British Parachute Association (BPA)

Civil Aviation Authority Safety and Airspace Regulation Group (CAA

SARG)

Durham Tees Valley Airport (DVTA)

General Aviation Safety Council (GASCo)

Guild of Air Traffic Controllers (GATCO)

Light Aircraft Association (LAA)

Military Aviation Authority (MAA)

National Air Traffic Services (NATS)

Northumbria Gliding Club

Peterlee Parachute Centre

Unmanned Aerial Vehicle Systems Association (UAVS)

National Bodies

National Park

North East Chamber of Commerce

North East Local Economic Partership

English Heritage

Friends of the Earth

Natural England

Environment Agency

Department for Environment, Food and Rural Affairs (DEFRA)

Department for Transport (DfT)

Ministry of Defence (MOD

Local Authorities

Durham County Council

Gateshead Council

Newcastle City Council

North Tyneside Council

Northumberland County Council

South Tyneside Council

Sunderland City Council

Parish Councils, Resident Associations and Airport Consultative Committee

Brunswick Parish Council

Darras Hall Estate Committee

Dinnington Parish Council

Hazlerigg Parish Council

Heddon on the Wall Parish Council

Ponteland Town Council

Prestwick Residents Association

Woodlands Park Residents Association

Woolsington Parish Council

Woolsington Residents' Association

Airport Consultative Committee

Members of Parliament and Members of European Parliament

Elected members